Strathbogie Shire Council

# Victorian Government Advocacy Ask





# **Acknowledgement of Country**

Strathbogie Shire Council acknowledges the traditional custodians of the lands on which we strive, the peoples of the rivers and the hills of the Strathbogie Shire region who walked these lands for generations.

We pay our respects to the elders of the past, and the speakers of the first words, who lived in harmony with this country. We acknowledge the elders of the present, who seek to regain their culture, and to teach the elders of the future their law, their history and their language.

We pay our respects to them and extend that respect to all Aboriginal and Torres Strait Islander peoples today.

We honour their spirit – and the memory, culture, art and science of the world's oldest living culture through 60,000 years.

# Strathbogie Shire: Invest. Live. Visit. Play

Our region is fast becoming the destination for people to invest, live, visit and play.

We are seeing strong development in Nagambie and Euroa, and this is matched by demand as people look to relocate to our beautiful region.

> For those who are lucky to live in Strathbogie Shire we know how special our region is.

However, what was once our secret is now well-and-truly out.

To ensure we can support this growth – both business and residential – Strathbogie Shire Council will advocate to State and Federal governments for funding support.

Strathbogie Shire embraces more than 1,550 businesses over 20 industry sectors who support over 10,000 residents who call the area their home.

Our people together with the natural attractions of the region sustain over \$56.1 million in tourism income each year.

For more than 150 years, the agricultural sector and the businesses that support and depend on those farms, form the backbone of our local economy.





















# The opportunity:

# Power failures during peak periods is a common occurrence throughout Strathbogie Shire.

In January 2019, Nagambie, Avenel, Longwood, Euroa and surrounds experienced an extended power outage lasting up to three days.

During the height of summer the heat was consistently reaching 40 degrees Celsius (Koob and Latimer, 2019, theage.com.au) and our power supply did not cope.

Outages occurred again in January and February 2020 at intermittent periods.

These repeated outages result in economic loss to retail and local industry providers and cause severe inconvenience and hardship for our residents and vulnerable citizens. The reason: A single Ausnet electricity supply connecting Benalla to Euroa via Violet Town is the only infrastructure to service the surrounding localities.

The electricity source connecting Nagambie from Seymour is also struggling. Growing tourism, residential and commercial investment use will continue to place severe strain on the power supply along with other utilities into the future.

The lack of energy security is one of the most significant barriers to attracting new small to medium businesses to Strathbogie Shire.

1. From left: Glen
Burnside (local business
owner), Shirley Saywell
(EEG chairperson and
local business owner)
and David Mawson
(Mawsons Bakery
owner).



# The benefits:

With a moderate climate and close proximity to Melbourne, Shepparton, Wangaratta and Benalla, Strathbogie Shire is conveniently located to import renewable energy generation into the grid.

However, the current lack of a secure and stable grid system prevents investment in large scale renewable energy in the region.

Council is keen to work with our communities with the view to implementing micro-grids (with battery storage and generator backup) as a sustainable means for energy security.

> This will ensure residents and businesses have independence and island-able capacity for townships on the Benalla AusNet line and the Seymour AusNet line.

This project provides opportunity for future renewables integration for townships and as AusNet advises, increases the potential for new small-medium businesses to connect to the grid that have previously faced limitations in the sector.

## The ask:

#### One.

We ask the Australian Energy Regulator (AER) takes into consideration rural community populations and land mass in an equitable measure to densely populated areas, when applying the Regulatory Investment Test for Distribution (RIT-D) process to determine upgrade approvals.

#### Two.

That the Victorian Government continues to support renewable energy programs to deliver microgrids and stand-alone power systems in the regions that will provide energy security and emergency resilience.

#### Three.

We urge that the Australian Energy Regulator reviews an Ausnet line upgrade from Seymour to Benalla in the vicinity of \$20 Million, in line with current development increases in Nagambie and Avenel, particularly if renewable funding is not provided.



- 3. Euroa Energy and Mondo sponsored truck trailer curtain promoting the Euroa Microgrid project
- 4. Microgrid stakeholders: Bruce Thompson, Shirley Saywell, The Hon. Jaclyn Symes MP, Rob Morphet, Matt Charles-Jones (Mondo Power), Charlie Brydon, Luke Scott (Globird), Tom Brown (DELWP).




# **Profile:**

"On a sunny day in Euroa the six tenanted apartments above the bakery are now making their own clean energy.

Euroa Connect, with partner Mondo Power, has installed large arrays on six business premises and linked the energy production of five of them with batteries.

> These businesses are now enjoying the co-benefits of cheaper power, better energy management, sharing knowledge and being part of the change."



















# The opportunity: A safer, more resilient, road network

In October 2022 Strathbogie Shire was impacted by flooding which, in some areas, peaked above major flood levels.

More than 40 homes were inundated, the agricultural sector lost crops, feed and stock, and businesses across the region were shut down, some for the unforeseeable future.

Strathbogie Shire Council's road network was also significantly damaged.

Across our Shire we have 2210km of roads – 1465km unsealed and 748km sealed. On top of this there are 521 bridges and culverts to maintain.

Maintenance of this extensive road network is a significant ask, even when conditions are good.

With about 7500 ratepayers our ability to generate enough revenue to cover the actual costs to construct, maintain and upgrade roads and other assets is impossible without assistance from State and Federal governments.

We are a small rural shire and an asset-heavy level of government.

We manage our road maintenance responsibility prudently, considering the combined impacts of climatic conditions, rate capping and reduced government grants.

However, the continued lack of government investment in roads, maintenance, and infrastructure renewal, will have long-term impacts on the quality and safety of local roads across Strathbogie Shire.

Recent flooding and ongoing wet weather have deteriorated road surfaces to a point where some sections are difficult to navigate without significant reductions in speed. This is not just frustrating for our community; it is a safety concern.

There has been a large increase in pavement failures due to the rain penetrating the sealed surface.

The current cost of sealed road major patching works in our area can be between \$85 - \$125 per square meter depending on depth of pavement.

The unsealed road infrastructure consists of roads which have a 150mm layer of manufactured material, typically a class 3 crush rock, and some instances Non-Descript Crushed Rock (NDCR) which is widely used for sheeting.

Heavy rain and flooding have deteriorated these roads, and, in some instances, the whole road base has been washed away.

The current cost to lay and compact the material to the original condition is about \$65 per lineal meter laid at a 4.5m pavement width.

Before the floods we had 227.68km of road that had been affected by ongoing wet weather requiring a re-sheet, equating to \$14,799,070 to restore it back to the condition it was three years ago.

# Post flooding, we estimate the damage bill could be three times this amount - reaching as high as \$50 million.

Council officers are working around the clock, yet we are not keeping up.

We've been forced to enact the force majeure clauses in our Road Management and Tree Management plans.

We simply cannot provide the service levels outlined in these plans.

Cover image.
From left to right:
Member for Nicholls
Sam Birrell MP, the
Honourable Catherine
King MP, Minister
for Infrastructure,
Transport, Regional
Development and
Local Government,
and Strathbogie Shire
Mayor Laura Binks

- 1. Chapmans Road, Boho South.
- 2. Kelvin View Road, Kelvin View
- 3. Mt Bernard Lane, Avenel
- 4. Mitchellstown Road, Mitchellstown
- 5. Pontings Lane, Bailieston
- 6. Senior Engineer Jeeva Ali inspecting the road flood damage

Strathbogie Shire Council Invest. Live. Visit. Play. 16

# The opportunity: A future solution for Kirwans Bridge

The flood event also forced the closure of the historic Kirwans Bridge.

An engineers' report completed post flood has found the bridge is structurally compromised and not safe for use by vehicles.


The news has been devastating for the Kirwans Bridge community and users of the bridge. We know how important access across the bridge is to residents and visitors.

We're grateful that we've been working with a passionate group of residents, the Kirwans Bridge Community Panel, to identify the best long term solution for the bridge.

Through this work, two options had been identified for the future of the bridge and work is progressing to design and cost these options. The two options have been identified for the future of the bridge, are:

- A new replica bridge (with pedestrian and cycling access), or
- Extensive structural repairs and strengthening works to the current bridge

This work is well underway, and we will have cost and detailed designs in coming months. However, we cannot put forward this advocacy ask without putting government on notice – Kirwans Bridge needs your help!





# The benefits:

Small rural Councils like ours cannot afford to upkeep the road network, which has been destroyed by rain and flood.

By providing funding opportunities for small rural shires to maintain and improve our road network we are making our roads safer for all users.

We are keen to implement constructive solutions that enhance the resilience of our road network and local bridges, but we need to ensure we have the funding to do this.

We want a safe, climate resilient road network for road users in our municipality.

We need a sustainable long term future for Kirwans Bridge.



1.&2. Kirwans Bridge

3. Road in Euroa



# The ask:

### One.

The redistribution of 2026 Regional Victoria Commonwealth Games funding to invest in critical roads and bridges projects in small rural and regional shires.

#### Two.

A commitment to improving funding for small rural shires to maintain their roads and bridges.

### Three.

Funding to implement solutions to enhance the resilience of the road network.

### Four.

A funding commitment to deliver a solution for Kirwans Bridge that extends the bridge life by more than 50 years.



22

# The opportunity:

The Greening Euroa Project is an innovative community driven project taking place in Strathbogie Shire.

It is being driven by a committee of passionate locals who came together to find a way to lessen the impacts of chronic water shortages in a rapidly warming climate.

> Adaptation to drought is important to provide a sustainable future for rural townships, communities and facilities.

Global engineering advisory firm GHD Group Pty Ltd released an August 2022 Aquanomics Report stating that the need for Australian investment in water adaptation infrastructure and better management of water recycling in rural areas, is imperative. This plan taps into the available excess water from the Euroa Wastewater Treatment Plant.

More than this, this proposal is the first of its kind in Victoria.

With the support of our local water authority, Goulburn Murray Water, this wastewater would be safely upgraded from Class C to Class B, before being piped underground to storage tanks throughout the Euroa Township.

Once the pipe is laid, water will be available to irrigate the many public ovals and sports grounds, that pride this community.

More than ever, community health and wellbeing are a priority for our region and by maintaining our green open spaces during prolonged dry periods, members of the public opportunities to get out and participate in community life through exercise and sporting activities.





## The ask:

This infrastructure will make our Shire a more climate resilient region, attractive to visitors and keep our open spaces green during years of climate variability and increasing water insecurity.

More than this, the purple standpipe and pipeline presents a clever solution to a growing concern for many rural communities about how to sustainably manage outdoor spaces in the scorching summer months.

> The Greening Euroa project is climate smart, cost efficient and community inspired. It demonstrates a smart use of a valuable resource while taking pressure off our potable water supply and our waterways heavily relied upon by farm dams and groundwater bores.

#### One.

\$3.8Million for construction and project delivery

Now we are asking for your help to bring this project to life?!

#LetsGreenEuroa







Cover image. Friendlies Oval, Euroa, one of the sites to benefit from this project

- 1. Euroa Memorial Oval, one of the sites to benefit from this project
- 2. New trees planted along the Sevens Creek, one of the sites to benefit from this project
- 3. Euroa Arboretum one of the sites to benefit from this project
- 4. Purple standpipe connected to water cartage truck with contractors.




# **Profile:**

"We know having green spaces in times of drought is increasingly important to our community. It is essential to community health and wellbeing.

The proposal would initially service the schools, their ovals and gardens, sporting fields and other community locations.

It would ensure that during times of drought our prized community spaces stay green, meeting a critical public health need.

The current coronavirus (COVID-19) pandemic has left us in no doubt about the positive benefits of increased physical activity and relaxation for mental and social health."







Strathbogie Shire Council Invest. Live. Visit. Play.

Council Plan 2021-2025, Strategic focus area 2: Live. Access. Connect. Action 2.6



# The opportunity:

Strathbogie Shire Council and the Euroa community has a vision. We want to develop an intergenerational destination nature-based play space in our town that is suitable for all ages and abilities.

Modern life has removed the traditional nature play many of today's adults experienced as children.

This project will help re-engage our childrens relationship with nature by bringing it back to the play and learning places of everyday life.

> Euroa is the perfect place located two hours from Melbourne. With a Tesla Electric Charge station, this proposal will not only support residents of the Shire with an exciting place to meet, but also those arriving at our Traveller's Rest and others who stop to charge their vehicle.

The Marsden Jacob Associates Report, 2016 Victoria's nature-based outdoor economy cited that residents and visitors to Victoria spend a minimum





\$7.4 Billion annually on nature-based outdoor activities and equipment purchases in Victoria. This shows there is need and demand from local, state and visitor populations to substantiate this equipment in Euroa.

A destination playground would create a place for families wanting a genuine child and youth friendly place to stop with a unique offering.

This community supported project will offer improved liveability and help strengthen Euroa and our Shire's reputation as a destination.

Increasing economic development with an estimated linger time of about 20 to 60 minutes providing local cafes and businesses with greater visitation and tourism expenditure.

Further to this, delivery of this project would support local jobs and provide equitable playground facilities to neighbouring regions and metropolitan councils.



# The benefits:

Research indicates that, when children play and learn in nature, they do so with more energy, engagement, imagination, and cooperation than in wholly artificial environments.

Sensory stimulation derived from interacting with natural environments allows children to learn with sight, smell, touch and sound.

Creating natural environments supports children to become environmentally engaged and show respect for the environment, and it is well known that physical activity is greatly beneficial for children's cognitive development, health and wellbeing.

From a sensory garden to explore, rocks to clamber over, to logs to balance on, the possibilities to interact with nature and the environment are endless.

It is proposed the all-abilities play space will be designed with the people who will use it most. This means extensive consultation with children, young people, families, grandparents and carers.

## The ask:

#### One.

A commitment to fund the \$1.5million design and delivery of a Nature Based Play Space for Euroa.



Cover image. Wangaratta Children's Garden

2 and 3. Mansfield Botanic Park Playground

1, 4 and 5. Wangaratta Children's Garden



# **Profile:**

"As a mother with young children I know and understand the importance of encouraging playtime in the natural environment of where we live.

Euroa and neighbouring areas are experiencing a baby boom at present and population growth in children aged 6 years and under.

It is important that we meet the developmental needs and demands of this generation and build the infrastructure to provide this active and inclusive space for everyone to enjoy.

We have observed visitors to the township pull-up at the current playgrounds which are restrictive in age, size and sensory applications, and our community wants us to address this."

1. Mansfield Botanic Park Playground








# The opportunity:

The Balmattum Hill Mountain Bike Trail Planning Project will enable the development of an investmentready detailed project plan to build a universally accessible trail for mountain bike riding at Balmattum Hill on the outskirts of Euroa at the gateway to the Strathbogie Ranges.

It's a partnership project with the Euroa community who has already undertaken considerable work to progress the concept of a mountain bike trail at Balmattum Hill.


> Preliminary advice tells us the site is highly suitable for all abilities, including universally accessible trails.



According to experienced mountain bike trail builders it will, when completed, be comparable to some of Australia's more iconic riding locations offering amazing views and unique trail features.

Cover image, 1, 3 and 4. Mountain bike riding (location indicative only) 2. Environment along

the Sevens Creek, at the foot of Balmattum Hill



# The benefits:

There are countless benefits to this project for our municipality. Designs of the trails would include support facilities that add value to the visitor experience, including:

#### Generating overnight, or longer stays, and significant tourism and economic outcomes

- Increased sport tourism and visitation to Euroa and surrounds
- Enhanced opportunity for affordable participation in mountain bike riding
- Increasing community health
- · Increasing mental health, and
- Reducing stress and increasing participant concentration spans.

# The ask:

#### One.

\$250,000 funding for a detailed plan for development of a Mountain Bike track at Balmattum Hill.











